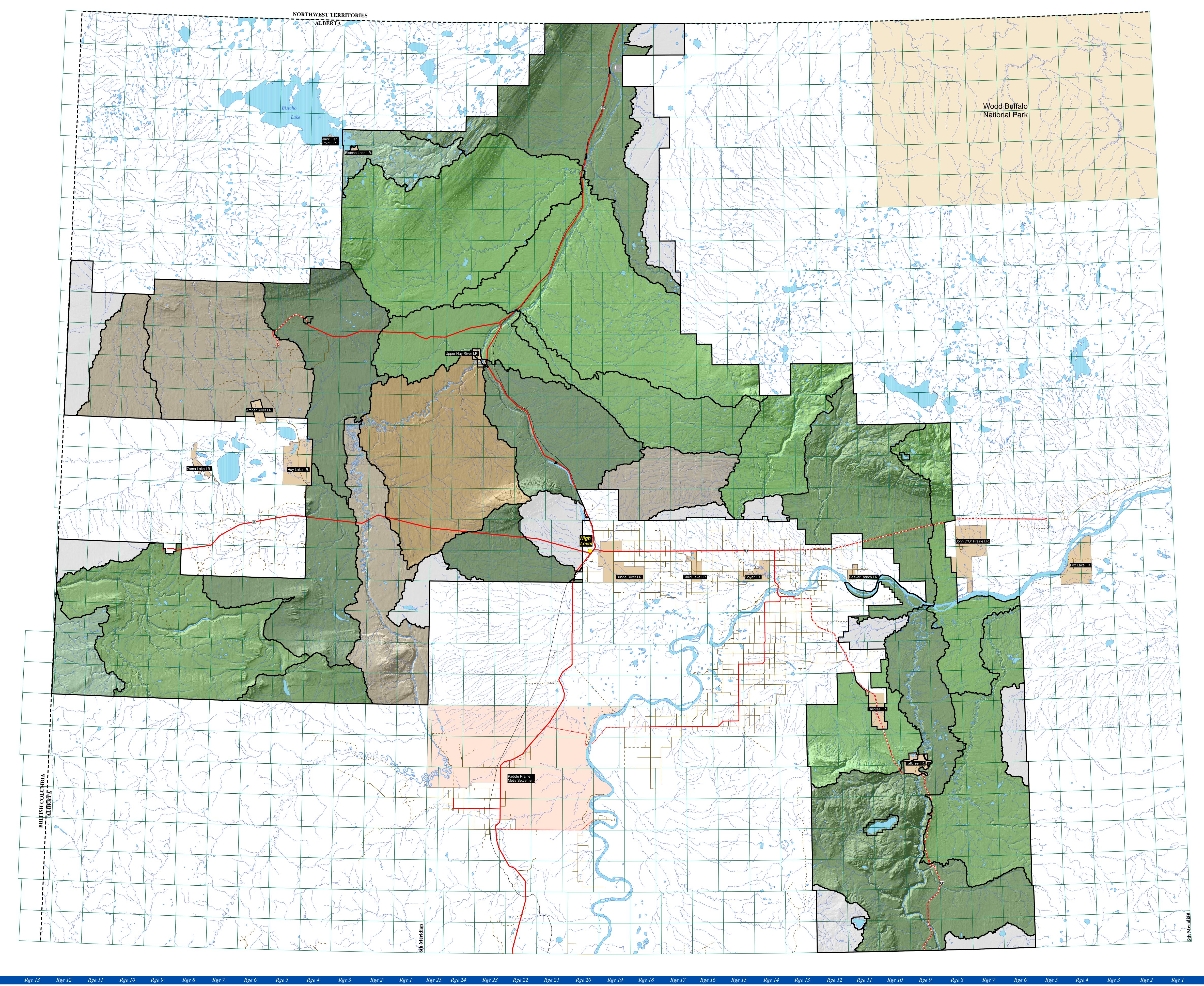


CUMULATIVE WATERSHED DISTURBANCE AND HYDROLOGIC RECOVERY ANALYSIS

Time: 50 Year Projection

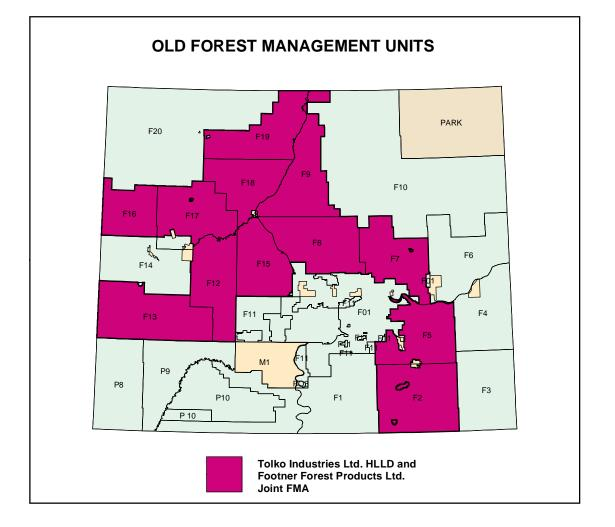


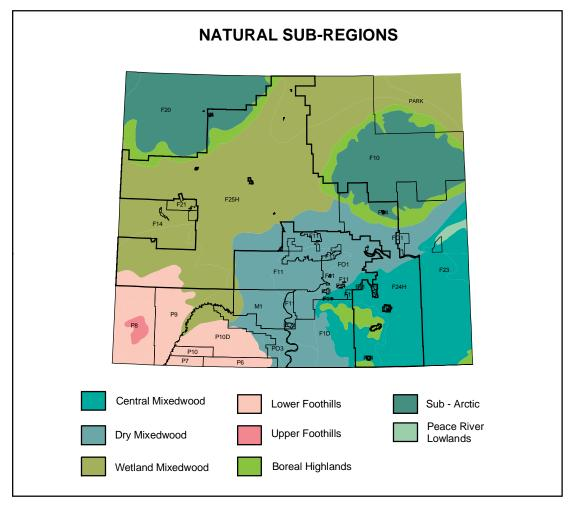


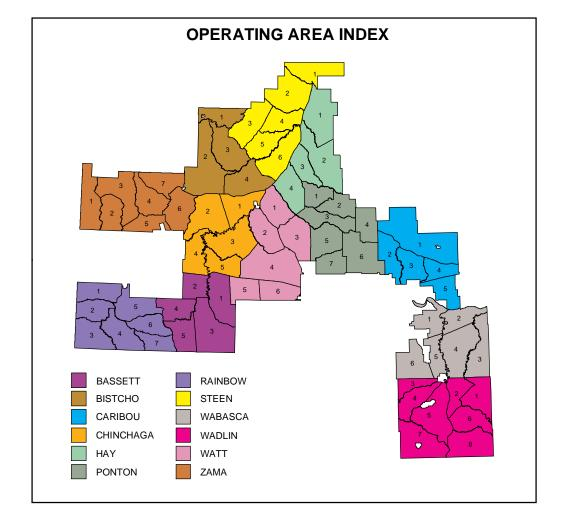


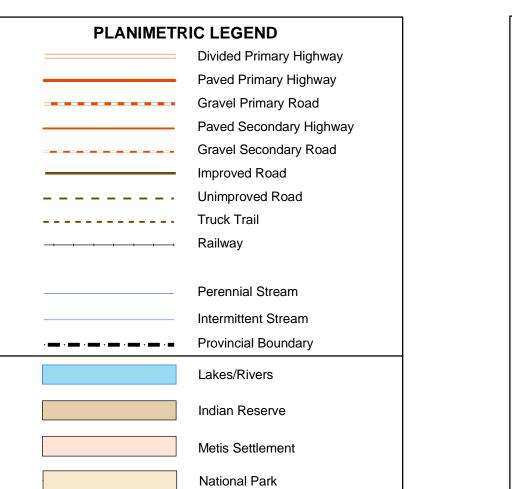
PROVINCIAL INDEX

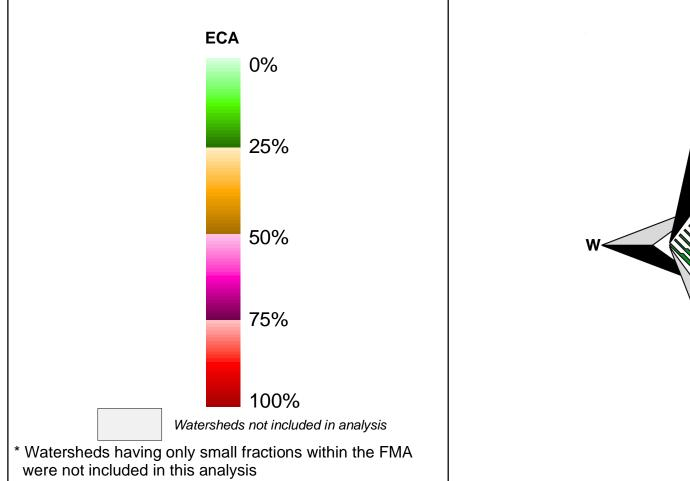
Tolko Industries Ltd. HLLD and Footner Forest Products Ltd. Joint FMA




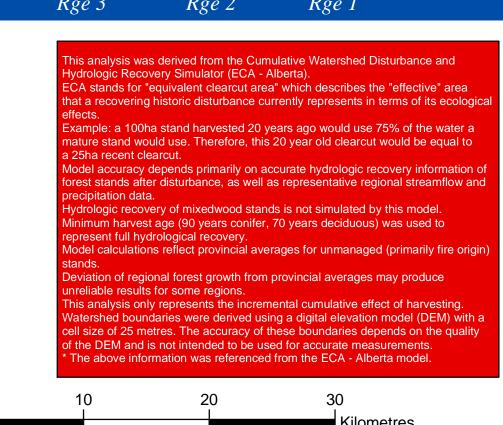












Map Version: 1.00
Original Map Scale: 1:300,000
Map Date: October 7, 2003
Map Production: Silvacom Ltd.
Silvacom Ref: H-065

Map File: ./watershed/wshed_map_07oct2003_50.mxd Data is our core business TA